# Geologic Assessment of Arsenic in Groundwater Josh Gathro, Utah State University Research Mentors: Joan McLean, Dr. Ryan Dupont, and William Fullmer, Utah State University

# Problem Statement

Arsenic (As), a naturally-occurring known carcinogen, was detected in monitoring wells in Cache Valley. This research was conducted to:

- Identify where As is most concentrated within groundwater system and what the potential sources may be
- Analyze and compare groundwater As levels between fall and spring in order to understand dynamics of As behavior
- Gain understanding of geochemical mechanisms that may release As into groundwater, allowing it to mobilize

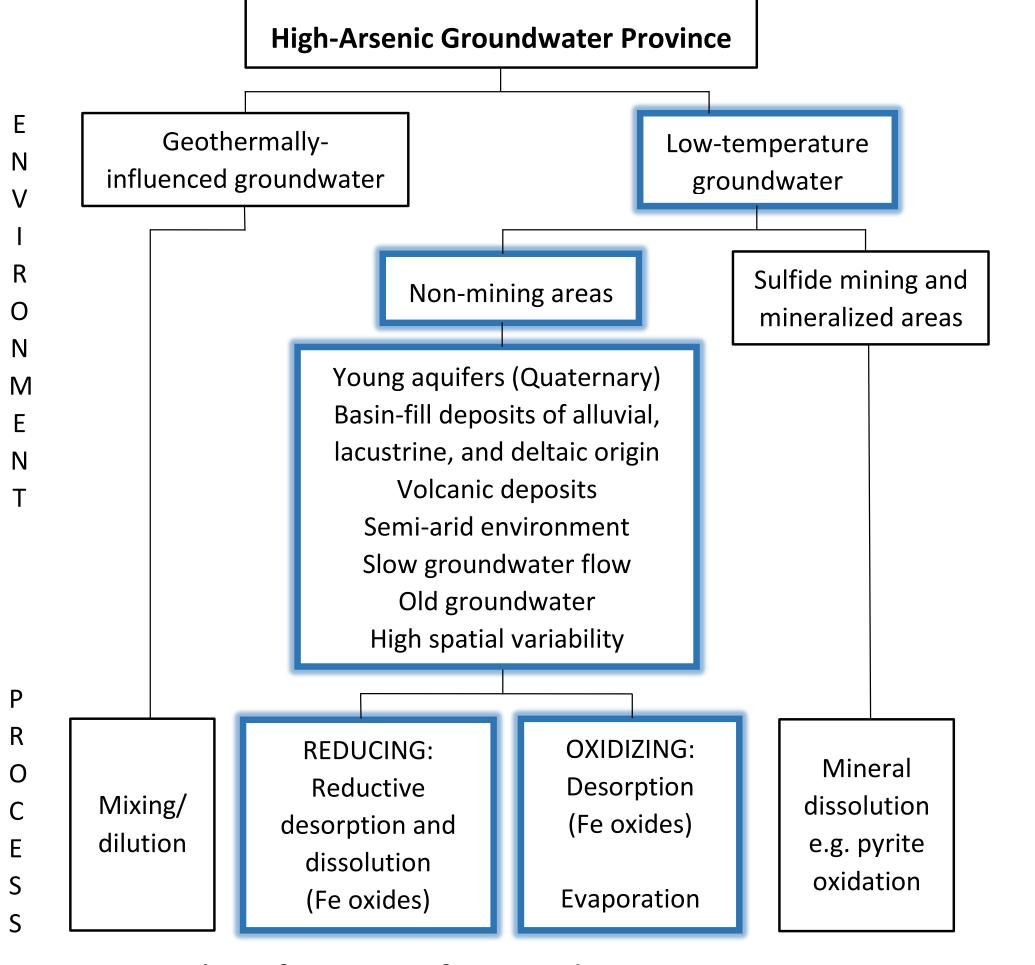


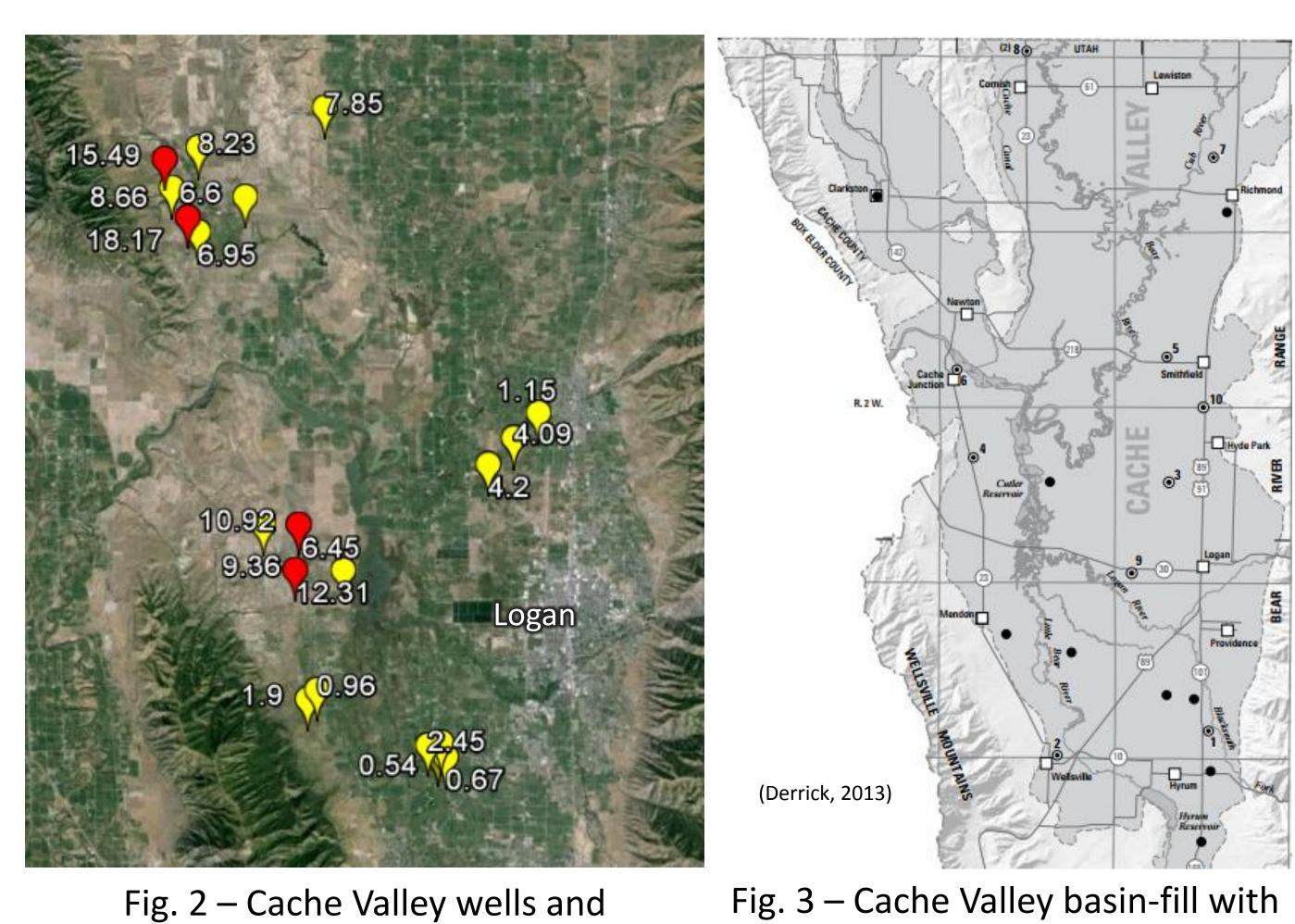
Fig. 1 – Classification of groundwater environments prone to As problems, highlighting local processes (modified from Smedley, 2001).



# Research Methods

### **Evaluation of Previous Work:**

- Assess potential As contribution from anthropogenic and natural sources
- Compile available geologic and groundwater data to understand aquifer system and correlate findings
- Sampling:
- In Fall 2014, 20 private wells in Cache Valley were sampled for baseline analysis
- In Spring 2015, 7 of original wells were re-sampled Analysis:
- Field and lab analysis for pH, DO, As (III), As (V), Fe (II), Sulfide, Anions, Total Metals, and Organic Carbon
- Evaluate connection between geologic setting and water chemistry



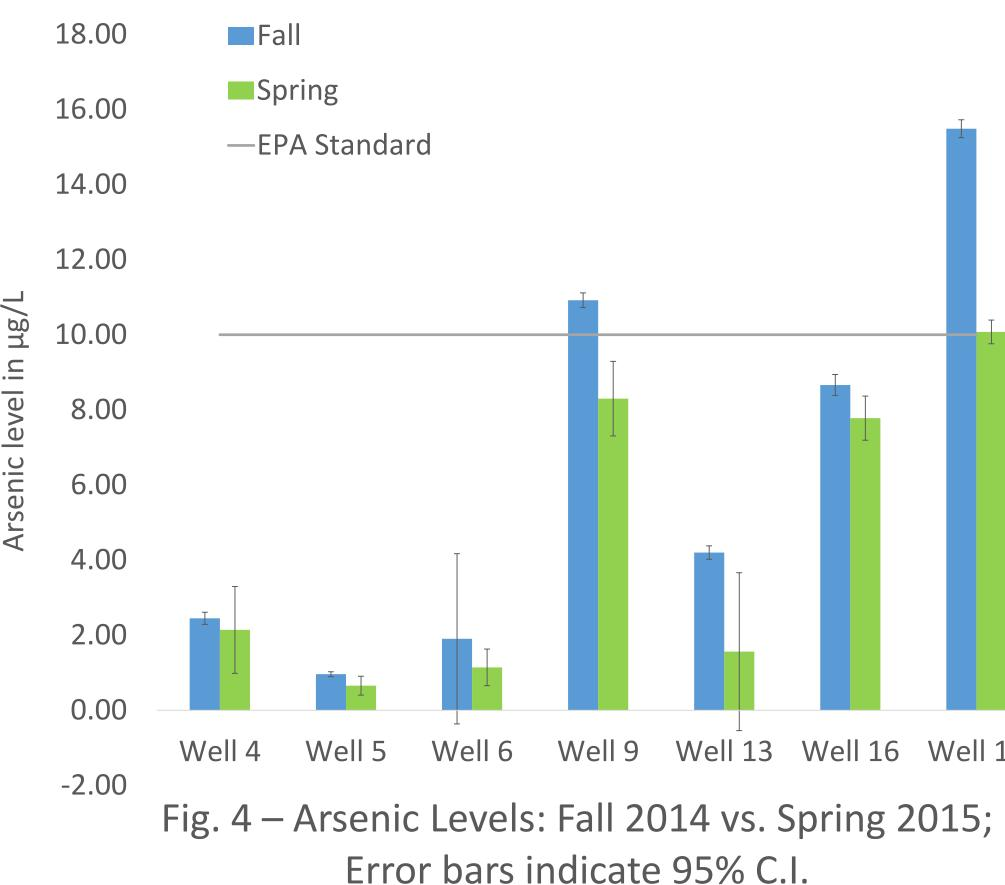
As concentrations; red >10  $\mu$ g/L

volcanic formation along margin



# Results

- As contamination is natural; positive correlation between volcanic deposits and areas of high As (Fig 2 & 3)
- Spring Arsenic declined from Fall (Fig 4)
- Possible mechanisms: changes in redox conditions, dilution, and microbial activity (Fig 1)



# Impact

- This study relates previous As research to specific conditions in Cache Valley.
- Well owners in the valley should monitor well water regularly.
- Further research on As in soils is needed to describe surface processes.

http://iutahepscor.org



